ACTION PLAN								
Area 0 -								
Maintenance -								
Key issues -	Key issues -							
Opportunities -								
Task	2017	2018	2019	2020	Longer Term or Potential Capital Projects	Progress (to be edited annually)		
Roads								
Grounds Maintenance								
Street Furniture & Lighting								
Planting								
Paving, Paths & Surfaces								
Building Maintenance								

Area 1 - A2 Corridor, Shooters Hill, 2.47 hectares.

Maintenance - Greenwich on northern side, Lewisham on southern side.

Key issues - Illegal parking, crossings, lighting & signs, visual intrusion, litter.



Opportunities - Low grass banking, separate bicycle path, simplified signs & lights.

Task	2017	2018	2019	2020	Longer Term or Potential Capital Projects	Progress (to be edited annually)
Roads					Consider reworking junctions (TfL)	
Roads						
Grounds Maintenance	re-seeding of perimeter bunds with wild flower mix		re-seeding of perimeter bunds with wild flower mix			Maintenance of new bunds
Street Furniture & Lighting						
Planting	re-seeding of perimeter bunds with wild flower mix		re-seeding of perimeter bunds with wild flower mix			Annual maintenance programme
Paving, Paths & Surfaces						
Building Maintenance						

Area 2 – Charlton Way / Folly Pond / Circus Field & Maze Hill. Transition between Greenwich Park & heath, 10.32 hectares.

Maintenance - Greenwich.

Key issues - Landscape & maintenance issues - heath to park wall, folly pond & circus field.



Opportunities – Gateway to World heritage Site / Continue to improve pond for wildlife.

Task	2017	2018	2019	2020	Longer Term or Potential Capital Projects	Progress (to be edited annually)
Roads					Remove remnant Duke Humphrey Road	
Grounds Maintenance	Reinstatement of circus field following London Marathon, Funfairs and other events.					
Street Furniture & Lighting						
Planting						
Paving, Paths & Surfaces					Make the Blackheath Gate to Greenwich Park the principal entrance to the World Heritage Site from the south, with the main visitor facilities carefully placed within the replanted baroque avenue roundel inside the Park (Royal Parks)	
Building Maintenance					Toilet block to be refurbished or demolished	

Area 3 - Vanbrugh Pits. Most significant area of natural heath, 6.77 hectares.

Maintenance - Greenwich.



THE

Opportunities - Improve acid grassland – includes rare harebell & other interesting flora.

Task	2017	2018	2019	2020	Longer Term or Potential Capital Projects	Progress (to be edited annually)
Roads					Narrow Maze Hill at existing one way section	
Grounds maintenance	Protective mowing regime continued. Public clean up days in the spring supported by RBG staff	Protective mowing regime continued. Public clean up days in the spring supported by RBG staff			Review road crossing Vanbrugh Pk Rd and V P Terrace. Drop curbs requested	
Street Furniture & Lighting						
Planting	Working in partnership with community representatives to remove invasive species.	Working in partnership with community representatives to remove invasive species.				
Paving, Paths & Surfaces		Bunds installed to prevent unauthorised vehicular access				
Building Maintenance	N/A	N/A	N/A	N/A		

Area 4 - Eastern Greens / Triangle Green / Paragon Field / Morden Green / The Paragon / Prince of Wales Pond, 9.61 hectares.

Maintenance - Lewisham.

Key issues - Ecology / Maintenance issues.



Opportunities - Consult adjacent land owners, favour native tree species, extend horse chestnuts.

Task	2017	2018	2019	2020	Longer Term or Potential Capital Projects	Progress (to be edited annually)
Roads					To north of Paragon Field redesign fire engine access sympathetically (LBG). Remove 'clutter' from roundabout at junction of South row and St German's Place (LBG)	
Grounds Maintenance	Review meadow areas and additional edges	Soil surveys undertaken				
Street Furniture & Lighting		Replace damaged seats and bins, new bollards for St Germans Place; Benches replaced with memorial benches	Bollards to be extended and bund developed			
Planting	Project to improve the Prince of Wales Pond, new planting and islands, instillation of wildflower bund running adjacent to St Germans Place					Ongoing communication with school preventing parents from driving onto the Heath
Paving, Paths & Surfaces						
Building Maintenance					Restore drinking fountain at Prince of Wales Pond	

Area 5 - East Heath / Riding Field / Lincoln Field / West Kent Field / Old Donkey Pit. Mostly closely mown used for sports pitches / fairs, 28.35 hectares.

Maintenance - Lewisham.



Key issues - Some redundant street furniture / lights / path maintenance.

Opportunities - More litter bins / replacement street furniture / new paths.

Task	2017	2018	2019	2020	Longer Term or Potential Capital Projects	Progress (to be edited annually)
Roads						
Grounds maintenance	Continue with 5 year unmown area outside of Clarendon Hotel, increase meadow stirps running adjacent to roads where possible	Increased meadow grasslands following consultation with the BJWP	Bunds to be placed on sensitive parts of the heath		Playing pitch strategy completed, demand for new changing rooms confirmed	New wild flower bunds installed
Street Furniture & Lighting			Timber Bollards to be installed around Church		Work with BJWP to increase number of bins in the area	
Planting						
Paving, Paths & Surfaces	Overlay footpath from Prince Charles Way toward Price of Wales Pond					
Building Maintenance					Funding bid to build new changing rooms and heath keeper facilities. Review future of Tea Hut	

Area 6 - West Heath / Dartmouth Field / Marr's Ravine. Good ecological character, 15.51 hectares.

Maintenance - Lewisham.

Key issues - Illegal parking / road edge & path maintenance / litter.

Opportunities - Strengthen ecological areas and character.



Task	2017	2018	2019	2020	Longer Term or Potential Capital Projects	Progress (to be edited annually)
Roads					Review road edge and frontage at Golf House on Goffers Road	
Grounds maintenance	Assessment of the field in advance of the OnBlackheath Festival	Assessment of the field in advance of the OnBlackheath Festival - possible move event to end of July but determine impact on Meadow				
Street Furniture & Lighting						
Planting						
Paving, Paths & Surfaces						
Building Maintenance						

Area 7 - Holly Hedge House, good ecological character, owed by Territorial Army, 4.08 hectares.

Maintenance - Lewisham.



Opportunities - Strengthen ecological character.



Task	2017	2018	2019	2020	Longer Term or Potential Capital Projects	Progress (to be edited annually)
Roads		New width restricor for Mounts Pond road				
Grounds maintenance	Work with Forest School provider to ensure safe area for Forest School	Work with Forest School provider to ensure safe area for Forest School	Forest school to include education on meadow management			
Street Furniture & Lighting	Look to repalce remaining open top dustbins		Cycleway signage to be updated 2019		Bespoke signage required for heath – directional fingerposts and cycleways etc	
Planting						
Paving, Paths & Surfaces						
Building Maintenance						

Area 8 - Church Field & Tranquil Vale. Used for sitting & informal sports, important setting for All Saints, 3.96 hectares.

Maintenance - Lewisham.

Key issues - Setting for Church needs to be improved.



Opportunities - Redesign of Parking Areas / Restore church railings.

Task	2017	2018	2019	2020	Longer Term or Potential Capital Projects	Progress (to be edited annually)
Roads					Consider redesign of parking area around All Saints Church	
Grounds maintenance						
Street Furniture & Lighting	New Xmas lighting in trees					
Planting	Re-stock Rose bed					
Paving, Paths & Surfaces						
Building Maintenance					Imporve setting of All Saints Church	

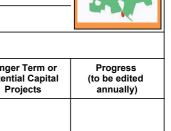
Λ.	\sim τ	-			ΔNI
ΔІ			ш	\mathbf{P}	Δ IXI

Area 9 - Grote's Place. Semi circular green, 0.69 hectare.

Maintenance - Lewisham.

Key issues - Continue existing maintenance regime.

Opportunities - Popular sitting area.




Task	2017	2018	2019	2020	Longer Term or Potential Capital Projects	Progress (to be edited annually)
Roads						
Grounds maintenance						
Street Furniture & Lighting						
Planting						
Paving, Paths & Surfaces						
Maintenance / Clearance /Building maintenance						

Area 10 - Eliot Place. Close mown greens, bordered by mature trees, 2.41 hectares.

Maintenance - Lewisham.

Key issues - Continue existing maintenance regime.

Opportunities -



Task	2017	2018	2019	2020	Longer Term or Potential Capital Projects	Progress (to be edited annually)
Roads						
Grounds Maintenance		Forest school to utilise area	Forest school to continue to utilise area			
Street Furniture & Lighting						Replacement memorial benches
Planting						
Paving, Paths & Surfaces	Overlay poor areas of footpath running adjacent to Hare and Billett Road				Retsore all pathways as part of English Heritage bid	
Building Maintenance						

Area 11 - The Orchard & Aberdeen Terrace. Greens bounded by residential housing, 1.59 hectares.

Maintenance - Lewisham

Key issues - Continue existing maintenance regime.

THE

Opportunities -

Task	2017	2018	2019	2020	Longer Term or Potential Capital Projects	Progress (to be edited annually)
Roads						
Grounds maintenance						
Street Furniture & Lighting	Change open top bins	Bins replaced				Bollards removed , new bins installed
Planting						
Paving, Paths & Surfaces						
Building Maintenance						

Area 12 - Eliot Pits. A sharp slope facing south with substantial scrub & plane tree cover, 2.41 hectares.

Maintenance - Lewisham.

Key issues - Continue existing maintenance regime.

THE

Opportunities -

Task	2017	2018	2019	2020	Longer Term or Potential Capital Projects	Progress (to be edited annually)
Roads						
Grounds maintenance	Remove self set saplings around wall of Grey Ladies	Consider crown lifting trees in this area to improve visibility				
Street Furniture & Lighting						
Planting		Forest school uses space to encourage learning through outdoor experience	Forest school to continue using space to encourage learning through outdoor experience (Pre-school and After-school clubs)			
Paving, Paths & Surfaces	Assess impact of desire lines					
Building Maintenance						

Area 13 - Rangers House. High, open expanse of heath, 4.62 hectares.

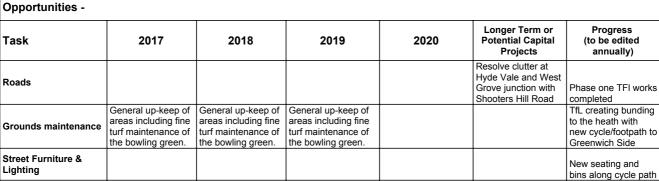
Maintenance - Greenwich

Key issues - Visual intrusion by vehicle parking.

Planting

Paving, Paths & Surfaces

Building Maintenance



Building review by

DRES



Meadow planting to A2 bund

New Cycle path

Area 14 - Hyde Vale. Long grass & birch, natural heathland, good views, 2.62 hectares.

Maintenance - Greenwich.

Key issues - Continue existing maintenance regime, perceived safety / access issues due to encroaching scrub.



Opportunities - Retain open views.

Task	2017	2018	2019	2020	Longer Term or Potential Capital Projects	Progress (to be edited annually)
Roads						
Grounds maintenance	Thining of scrub to allow adequate light into grass meadow and improve local security		Thining of scrub to allow adequate light into grass meadow and improve local security			
Street Furniture & Lighting						
Planting						
Paving, Paths & Surfaces	Exposure of historical coduit including reistatement of grass area and protective fencing				Improve the settings of the Conduit House - Scheduled Ancient Monument and the listed drinking fountain	
Building Maintenance						

Area 15 - Point Hill / West Grove. Extensive chestnut / plane trees, good views, 3.51 hectares.

Maintenance - Greenwich.

Key issues - Litter / replanting trees.

Opportunities - Restore acid grassland / knotted clover / retain views.



Task	2017	2018	2019	2020	Longer Term or Potential Capital Projects	Progress (to be edited annually)
Roads						
Grounds maintenance	pruning of vegitation to expose straegic veiw of London	Planting of trees; Landscape Improvement			Continue to work with the Greenwich Society to deliver further Landscape Improvements.	
Street Furniture & Lighting	New handrail installed at steps to the Point	2 new bins installed; New railings and sign; New seating area; RBG working with Greenwich Society	Replacement of wooden bollards to prevent unauthorised vehcilar access		Continue to work with the Greenwich Society to install further new benches.	Reinforce ground or put paving in place under seats to reduce erosion
Planting					Proposal to install additional London Planes around perimeter of the Point.	
Paving, Paths & Surfaces		Resurfacing of viewing area at The Point; RBG working with Greenwich Society			Continue to work with the Greenwich Society to deliver further Landscape Improvements.	
Building Maintenance						